Aumb. 47.



THE

NEW ZEALAND GAZETTE.

Published by Luthority.

WELLINGTON, THURSDAY, SEPTEMBER 4, 1890.

(L.S.)

Revoking the Setting-apart of Land for Leasing as a Small Grazing Run in Wellington Land District.

(L.S.)

ONSLOW, Governor. A PROCLAMATION.

A PROCLAMATION. The pursuance and exercise of the powers and authorities conferred upon me by the sixth section of "The Land Act, 1885," I, William Hillier, Earl of Onslow, the Governor of the Colony of New Zealand, do hereby declare that, from and after the day of the date hereof, the Proclamation of the sixteenth day of July, one thousand eight hundred and eighty-six, by His Excellency the Governor, setting apart the section of land mentioned in the Schedule hereto for leasing as a small grazing run, shall be and the same is hereby revoked in so far as it relates to the run mentioned in the Schedule hereto. in the Schedule hereto.

> SCHEDULE. WELLINGTON LAND DISTRICT.

Survey District.	Section.	Block.	Area.
Onoke	99	I.	A. R. P. 1,921 0 0

Given under the hand of His Excellency the Right Honourable William Hillier, Earl of Onslow, of Honourable William Hillier, Earl of Onslow, of Onslow in the County of Salop; Viscount Cranley, of Cranley in the County of Surrey; Baron Onslow, of Onslow in the County of Salop, and of West Clandon in the County of Surrey; Baron Cranley, of Imbercourt; Baronet; Knight Grand Cross of the Most Distinguished Order of Saint Michael and Saint George; Governor and Com-mander - in - Chief in and over Her Majesty's Colony of New Zealand and its Dependencies, and Vice-Admiral of the same; and issued under the Seal of the said Colony, at the Government House, at Wellington, this twenty-ninth day of August, in the year of our Lord one thousand eight hundred and ninety. G. F. RICHARDSON.

G. F. RICHARDSON. Minister of Lands.

GOD SAVE THE QUEEN !

Setting apart Land in the Marlborough Land District for Leasing as Small Grazing Runs under "The Land Act, 1885."

ONSLOW, Governor. A PROCLAMATION.

BY virtue and in exercise of the powers and authorities B vested in me by the one hundred and ninety-seventh section of "The Land Act, 1885," and of every other power and authority enabling me in that behalf, I, William Hillier, Earl of Onslow, the Governor of the Colony of New Zealand, do hereby declare that the land enumerated in the Schedule hereto shall be subject to the provisions of reactions one hundred out and ninety with to two hundred and sections one hundred and ninety-eight to two hundred and nineteen of Part VII. of "The Land Act, 1885," relating to small grazing runs.

SCHEDULE.

SCHEDULE. ALL that area in the Marlborough Land District, situated in Nydia Bay, being part of Block I., Tennyson Survey District, and part of Block IV., Wakamarina Survey District, con-taining by estimation 720 acres. Bounded towards the north-east by Section No. 1, Block I., Sections Nos. 121, 136, 108, and a leading spur to a forest reserve; towards the north-west by that forest reserve; towards the south-west by a proposed forest reserve; and towards the south-east by another leading spur to the commencing-point. Also all that area in the Marlborough Land District, situated in Mahau Sound, being part of Block V., Link-water Survey District, containing by estimation 620 acres. Bounded towards the north by a proposed forest reserve; towards the east by Section No. 112; towards the south by Mahau Sound; and towards the west by Section No. 88 and the eastern boundary-line of that section produced to the commencing-point.

the commencing-point. As the aforesaid areas are more particularly delineated on the official map, deposited in the office of the Chief Sur-veyor, Blenheim.

Blenheim. Given under the hand of His Excellency the Right Honourable William Hillier, Earl of Onslow, of Onslow in the County of Salop; Viscount Cranley, of Cranley in the County of Surrey; Baron Onslow, of Onslow in the County of Salop, and of West Clandon in the County of Surrey; Baron Cranley, of Imbercourt; Baronet; Knight Grand Cross of the Most Distinguished Order of Saint Michael and Saint George; Governor and Com-mander-in-Chief in and over Her Majesty's Colony

ERRATUM.—In New Zealand Gazette No. 46, of the 28th August, 1890, page 960, application for registration of a trade-mark (No. 105), through an error in drawing up the application, the name "John McIntosh" was insorted. It should have been "James McIntosh."

of New Zealand and its Dependencies, and Vice-Admiral of the same; and issued under the Seal of the said Colony, at the Government House, at Wellington, this thirty-first day of August, in the year of our Lord one thousand eight hundred and piper. and ninety.

G. F. RICHARDSON, Minister of Lands. GOD SAVE THE QUEEN !

Bringing Sections 105 to 115 of "The Resident Magistrates Act, 1867," into force in Taranaki District.

(L.S.)

(L.S.)

ONSLOW, Governor. A PROCLAMATION.

WHEREAS by "The Resident Magistrates Act, 1867," it is enacted that it shall be lawful for the Governor from time to time, by Proclamation in the New Zealand Gazette, to declare that, from a day to be in such Proclama-tion fixed, sections one hundred and five to one hundred and fifteen, both inclusive, having special reference to persons of Inteen, both inclusive, having special reference to persons of the Native race, or such of those sections as shall be in such Proclamation specified, shall come into operation in such districts of the colony as shall be in such Proclamation specified, and until so proclaimed, and in places not included in any such district, such sections shall not be in force : Now, therefore, I, William Hillier, Earl of Onslow, the Governor of the Colony of New Zealand, in pursuance and exercise of the powers and authorities so vested in me as aforessid do hereby proclaim and declare that from and after

aforesaid, do hereby proclaim and declare that, from and after the fourth day of September instant, sections one hundred and five to one hundred and fifteen, both inclusive, having special reference to persons of the Native race, shall come into operation within the following Resident Magistrate's district. district :-Taranaki District.

Taranaki District. Given under the hand of His Excellency the Right Honourable William Hillier, Earl of Onslow, of Onslow in the County of Salop; Viscount Cranley, of Cranley in the County of Surrey; Baron Onslow, of Onslow in the County of Salop, and of West Clandon in the County of Surrey; Baron Cranley, of Imbercourt; Baronet; Knight Grand Cross of the Most Distinguished Order of Saint Michael and Saint George; Governor and Com-mander-in-Chief in and over Her Majesty's Colony of New Zealand and its Dependencies, and Vice-Admiral of the same; and issued under the Seal of the said Colony, at the Government House, at Wellington, this first day of September, in the year of our Lord one thousand eight hundred and ninety. and ninety.

ONSLOW, Governor.

A PROCLAMATION. N pursuance and exercise of the powers and authorities L conferred upon me by the one hundred and fifty-eighth section of "The Land Act, 1885," I, William Hillier, Earl of Onslow, the Governor of the Colony of New Zealand, do hereby resume possession of the lands described in the Schedule hereto, for road purposes.

SCHEDULE.

ALL that parcel of land situated in the Hawke's Bay Land District, containing by admeasurement 2 roods 39 perches, more or less, being a road of uneven width and a part of Section No. 8, Block IX., Tautane Survey District. Bounded towards the north by Section No. 8, Block IX., Tautane Survey District, 377.6 links; towards the east by a public road and Section No. 1, Block IX., Tautane Survey District, 168.7 links; towards the south by Section No. 1, Block IX., Tautane Survey District, 473.2 links; towards the west by Section No. 8 afore-District, 478'2 links; towards the west by Section No. 8 alore-said, 182'7 links, to the commencing-point : be all the afore-said linkages more or less; as the same is delineated on Map No. 658, deposited in the Survey Office, Napier. All that parcel of land situated in the Hawke's Bay Land

All that parcel of land situated in the Hawke's Bay Land District, containing by admeasurement 13 acres 2 roods 33 perches, more or less, being a road of uneven with traversing Section No. 1 of Block IX., Tautane Survey District. Com-mencing at a point on the northern boundary of the aforesaid Section No. 1, at a distance of 420.5 links from the south-east corner-peg of Section No. 8; thence in a south-westerly direction, 8243.9 links, to its intersection with the Rabbit-fence Reserve: be all the aforesaid linkages more or less; as the same is delineated on Map No. 658. deposited in the the same is delineated on Map No. 658, deposited in the Survey Office, Napier.

All that parcel of land situated in the Hawke's Bay Land District, containing by admeasurement 15 acres 1 rood, District, containing by admeasurement 15 acres 1 rood, more or less, being a road, 100 links wide, traversing Section No. 1 of Block IX., Weber Survey District. Commencing at a point in the Rabbit-fence Reserve; thence in a south-westerly direction, 12832.9 links, to the south-west corner-peg of Section No. 1 aforesaid : be all the aforesaid linkages more or less; as the same is delineated on Map No. 658, domain in the Survey Office Neutring deposited in the Survey Office, Napier.

Given under the hand of His Excellency the Right Honourable William Hillier, Earl of Onslow, of Onslow in the County of Salop; Viscount Cranley, of Cranley in the County of Surrey; Baron Onslow, of Cranley in the County of Surrey; Baron Onslow, of Onslow in the County of Salop, and of West Clandon in the County of Surrey; Baron Cranley, of Imbercourt; Baronet; Knight Grand Cross of the Most Distinguished Order of Saint Michael and Saint George; Governor and Commander-in-Chief in and over Her Majesty's Colony of New Zealand and its Dependencies, and Vice-Admiral of the same; and issued under the Seal of the said Colony, at the Government House, at Wel-lington, this third day of September, in the year of our Lord one thousand eight hundred and ninety. ninety.

G. F. RICHARDSON, Minister of Lands.

Approved in Council.

ALEX. WILLIS, Clerk of the Executive Council.

GOD SAVE THE QUEEN!

Exchange of Reserves in Auckland.

ONSLOW, Governor.

ORDER IN COUNCIL.

At the Government House, at Wellington, this third day of September, 1890.

Present:

HIS EXCELLENCY THE GOVERNOR IN COUNCIL. WHEREAS the land mentioned in the first column of

WHEREAS the land mentioned in the first column of the Schedule hereto was reserved for hospital pur-poses: And whereas, in the opinion of the Governor, it is expedient to exchange the said reserve for that mentioned in the second column of the Schedule hereto: Now, therefore, His Excellency the Earl of Onslow, the Governor of the Colony of New Zealand, by and with the advice and consent of the Executive Council of the said colony, and in exercise of the powers and authorities vested in him by the fourth section of "The Public Reserves Act, 1881," and the third section of "The Public Reserves Act, Amendment Act, 1889," doth hereby declare that, from and after the day of the date hereof, the said reserve men-tioned in the first column of the Schedule hereto shall be exchanged for the reserve mentioned in the second column of the Schedule hereto. of the Schedule hereto.

SCHEDULE.

Description and Purpose of	Description of Reserve to be
Reserve intended to be	obtained in
exchanged.	exchange therefor.

All that piece or parcel of land containing by admeasurement 1 acre, more or less, being called or known as Allotment No. 69 of the Town of Hamilton West, Provincial District of Auckland. Bounded towards the north-east by Tisdall Street, 183 links; towards the south-east by Allotment No. 68, 549 links; towards the south-west by Allot-ment No. 70, 183 links; and towards the north-west by Richmond Street, 549 links: be all the aforesaid linkages more or less. To be held for police purposes.

All that piece or parcel of An that piece or parcel of land containing by admeasure-ment 1 acre 1 rood 32 perches, more or less, being called or known as Allotment No. 59 of the Town of Hamilton West, Provincial District of Auck-land towards the land. Bounded towards the north-east by Tisdall Street, 256 links; towards the south-east by Richmond Street, 549 links; Allotment No. 407, 366 links; towards the north-west by Allotment No. 407 aforesaid, 49 links; again towards the north-east by Allotment No. 59A, 110 ease by Anotment No. 59A, 110 links; again towards the north-west by Allotment No. 59A aforesaid, 500 links: be all the aforesaid linkages more or less. To be held for a hospital endowment endowment.

ALEX. WILLIS, Clerk of the Executive Council.

W. R. RUSSELL.

GOD SAVE THE QUEEN!

Resuming Possession of Lands in Hawke's Bay.

SEPT. 4.]

Amended Regulation under "The Mining Act, 1886."

ONSLOW, Governor.

W HEREAS by "The Mining Act, 1886" (hereinafter termed "the said Act"), it is enacted that it shall be lawful for the Governor, subject to the provisions of the said Act, from time to time to make, alter, amend, or revoke rules and regulations for all and any of the purposes therein-after enumerated: And whereas it is expedient to revoke the regulation hereinafter specified, and to make other pro-

the regulation hereinatter specified, and to make other pro-vision in lieu thereof: Now, therefore, I, William Hillier, Earl of Onslow, the Governor of the Colony of New Zealand, in pursuance and exercise of the powers and authorities in that behalf con-ferred by the said Act, do hereby revoke regulation number twenty-three of the regulations issued on the twelfth day of New one theoremend oright bundwel and eighth source and of May, one thousand eight hundred and eighty-seven, and published in the New Zealand Gazette of the sixteenth day of May then instant, which said regulation relates to for-feiture of licensed holdings and special claims, and in lieu thereof do hereby make and substitute the following, namely :-

Licensed Holdings and Special Claims may be forfeited.

23. If any licensee or special claimholder fails or neglects to perform any condition contained or implied in his license or special-claim grant, or makes default for the space of sixty days in the payment of the required license-fee, application may be made by any person for the forfeiture of such license or special claim in the form or to the effect set forth in Schedule 4 hereto.

A copy of such application shall be served personally on the licensee or special claimholder, or in such other manner as the Warden may direct, or, at the discretion of the Warden, may be posted on some conspicuous portion of the ground for such time as the Warden may direct, together with a notice in the form or to the effect set forth in Schedule 5 hereto. At the inquiry in the notice mentioned, the Warden shall

take evidence in relation to the application, and the licensee's or special claimholder's answer to the neglect complained of; and shall decide on the whole facts of the case as to whether the land included in such license or special claim shall be forfeited or not.

As witness my hand, at Wellington, in the colony aforesaid, this twenty-seventh day of August, one thousand eight hundred and ninety.

THOS. FERGUS Minister of Mines.

Rural Lands in the Wellington Land District open for Sale or Selection.

ONSLOW, Governor.

ONSLOW, Governor. IN pursuance and exercise of the powers and authorities conferred upon me by the third section of "The Land Act Amendment Act, 1887" (hereinafter termed "the said Act"), I, William Hillier, Earl of Onslow, the Governor of the Colony of New Zealand, having received the report of the Surveyor-General in this behalf, as in the said section is provided, do hereby declare that the rural lands enumerated in the Schedule hereto shall be open for sale or selection, after the lapse of a period of not less than forty-five days from the date of the first public notification hereof, in the manner and upon the conditions mentioned in the said Act, and at the price per acre stated in the said Schedule.

SCHEDULE.

Section.	Block.	Area.	Cash Price per Acre.		Perpetual- lease Rent per Acre.
		District of	Wairarap	a.	
		A. R. P.	s. d.	s. d.	s. d.
107	V.	213 0 22	10 0	$12 \ 6$	06
108	"	$164 \ 1 \ 3$	$ \begin{array}{ccc} 10 & 0 \\ 10 & 0 \end{array} $	$12 \ 6$	06
These	two sect	tions were no			selection

on the 21st March, 1888, at 15s. per acré. Description of Land: Hilly and mountainous country, covered with birch, rata, &c., soil varies from poor to good; situate to the south of Cross Creek Railway-station, Western Lake District.

SMALL RUN.

Onoke District.

I. 1,921 0 0 10 0 12 6 0 6 99 | Description of Land: Hilly and mountainous country c overed with birch, rata, &c., soil varies from poor to good; situate to the south of Coal Creek Railway-station, Western Lake District.

As witness the hand of His Excellency the Governor, this twenty-ninth day of August, one thousand eight hundred and ninety.

> G. F. RICHARDSON, Minister of Lands.

> > Marsden.

Manukau.

Franklin.

New Plymouth.

Rangitikei.

City of Nelson.

Waimea-Picton. Wairau.

Napier.

Registrars of Electors appointed for all the Electoral Dis-tricts in the Colony.

ONSLOW, Governor.

TO ALL TO WHOM THESE PRESENTS SHALL COME, GREETING.

WHEREAS by an Act of the General Assembly of New Zealand initialed "The Registration of Electors Act, 1879," it is enacted that it shall be lawful for the Governor from time to time to appoint such Registrars, Clerks, and other officers as may be required to carry the provisions of the said Act into execution: Now know ye that I, the Governor of the said colony, in pursuance of the power and authority in me vested by the said Act, do hereby appoint the under-mentioned persons to be Registrars under the said Act for the electoral districts placed opposite their respective names :---

placed opposite their respective names :-

Evelyn Alfred Hastings .. Bay of Islands. Brobazon Disney O'Halloran Brabazon Disney O'Halloran Samuel Yeoman Collins ... •• .. Waitemata. .. Eden. Newton. City of Auckland. •• .. City of A .. Parnell. Samuel Yeoman Collins Ewen Donald McLennan ... • • Frederick James Burgess .. Thames. .. Theodore Minet Lawlor Thomas Kirk Te Aroha. Waikato. .. • • .. Graham Lord Greenwood East Coast. Arthur Harry Holmes Alfred Trimble •• Egmont. Waitotara. Wanganui. . . • • Garland William Woon Garland William Woon • • Alfred Ross .. •• William Lupton Dean Maurice Norman Bower Palmerston. Hawke's Bay. ۰. . . •• Maurice Norman Bower • • Waipawa. .. Masterton. Peter Skerrett ... Joseph John Freeth Robert Charles Black Wairarapa. City of Wellington. . . • • William Pattison James Henry Damant ... • • •• .. Hutt. . . Arthur Ashton Scaife • • • • Arthur Ashton Scaife ... John James Winsbury White ۰. ۰. Ernest Charles Kelling • • Buller. •• Henry Lucas ... William Alfred Barton Inangahua. .. Grey. .. Westland. . . Charles Arthur Barton Michael Lynskey ... Michael Lynskey Ashley. .. Kaiapoi. .. • • George Leslie Lee.. George Leslie Lee.. ••• •• Avon .. City of Christchurch. .. Heathcote. . . George Leslie Lee George Leslie Lee.. .. Halswell. • • William Shanaghan • • .. Akaroa. Peter Sinclair ... Hastings Mayow Lee Joseph Ward ... Caleb Ezekiel Sherratt Thomas Howley ... Selwyn, • • •• •• .. Ellesmere. Ashburton. • • • • •• Geraldine. •• • • Timaru. • • George Henry Graham William Gabriel Filleul Bateman Thomas Missen Waimate. • • ۰. Oamaru. Waitaki. ۰. • • . . Benjamin Harper . . Frederick George Downes William Joseph Hall Mount Ida. . . • • .. Port Chalmers. .. Peninsula. • • William Joseph Hall William Joseph Hall John Stewart Kennedy City of Dunedin. • • .. Dunedin Suburbs. .. Taieri. . . Alexander Nelson . .. Bruce. John Alexander Algie .. Clutha. .. Tuapeka. . . Henry John Abel .. Irving Willis Raymond Horatio Nelson Firth . . Mataura. • • • • . . Wakatipu. ۰. Alexander Millar Eyes Wallace. Invercargill. John Borrie .. John Borrie Awarua.

> As witness the hand of His Excellency the Governor, this thirtieth day of August, one thousand eight hundred and ninety.

W. R. RUSSELL

Chairman of Clyde Town Board, County of Wairoa, appointed.

ONSLOW, Governor.

ONSLOW, Governor. WHEREAS the resignation by Thomas Parker of his office as Chairman of the Clyde Town Board was accepted at a meeting of the said Board held on the twenty-eighth day of May, one thousand eight hundred and ninety: And whereas the said Board, at its next meeting, failed to elect some other member of the Board to be the Chairman thereof until the expiration of the term of office of such member as a Commissioner, and it is expedient that a Chair-man of the said Board should be appointed by the Governor, as provided in "The Town Districts Act, 1881:" Now, therefore, I, William Hillier, Earl of Onslow, the Governor of the Colony of New Zealand, in exercise of the powers vested in me by the said "Town Districts Act, 1881," do hereby appoint

GEORGE BRIDGER FLINT

to be the Chairman of the Clyde Town Board until the expiration of his term of office as a member of the Board of Commissioners of the said Clyde Town Board.

As witness the hand of His Excellency the Governor. this first day of September, one thousand eight hundred and ninety.

W. R. RUSSELL.

Member of Government Officers' Guarantee Board appointed.

Colonial Secretary's Office, Wellington, 2nd September, 1890. IS Excellency the Governor has been pleased to appoint

JAMES BARNES HEYWOOD, Esq., to be a Member of the Government Officers' Guarantee Board, under "The Government Officers' Guarantee Act, 1870," vice J. C. Gavin, Esq., resigned.

W. R. RUSSELL.

Deputy Registrar of Marriages, &c., appointed.

Colonial Secretary's Office, Wellington, 2nd September, 1890. TIS Excellency the Governor has been pleased to ap-point. point

HARRY GEORGE GREATBATCH to be Deputy of the Registrar of Marriages and of Births and Deaths for the District of Kawakawa.

W. R. RUSSELL.

Resident Magistrate to administer Slaughterhouses Acts, County of Peninsula, appointed.

Colonial Secretary's Office,

Wellington, 4th September, 1890. TIS Excellency the Governor has been pleased to appoint

EDGAR HALL CAREW, Esq., R.M.,

to be the Resident Magistrate who, acting together with any two Justices of the Peace, shall be charged with the administration of "The Slaughterhouses Act, 1877," within the County of Peninsula.

W. R. RUSSELL.

Member of Licensing Committee appointed.

Department of Justice,

Wellington, 28th August, 1890. H IS Excellency the Governor has been pleased to appoint

WILLIAM PRICE

to be a Member of the Licensing Committee for the District of Havelock, vice J. H. Reynolds, resigned.

W. R. RUSSELL.

Volunteer Corps disbanded.

Defence Office

Defence Office, Wellington, 3rd September, 1890. IS Excellency the Governor has been pleased to ap-prove of the disbandment of the under-mentioned Rifle Volunteer corps :--

Hampden Rifle Volunteers.

Otepopo Rifle Volunteers. Date of disbandment, 23rd August, 1890.

W. R. RUSSELL.

Special Order made by the Alfredton Road Board, County of Wairarapa North.

Colonial Secretary's Office,

Wellington, 1st September, 1890. THE following special order, made by the Alfredton Road Board, is published in accordance with "The Road Boards Act, 1882."

W. R. RUSSELL.

SPECIAL ORDER.

SPECIAL ORDER. THAT a special rate of §d. in the pound be levied on Sections 17 to 20, 29, 30, Block XI., Sections 210 to 213, 215, Block XII., Mangaone, for the repayment of a loan of £50 for formation on Pah Valley Road South; said rate to be an annually-recurring rate for twenty-six years, or until loan is repaid, to be paid in one sum on the 1st June each year; first payment to be made on the 1st June, 1891.

I certify that the above special order was duly passed. F. H. DUNDERDALE, Clerk.

Road Board Office, Alfredton, 26th August, 1890.

Special Order made by the Woodville Road Board, County of Waipawa.

Wellington, 3rd September, 1890. THE following special order, made by the Woodville Road Board, is published in accordance with "The Road Boards Act, 1882."

W. R. RUSSELL.

SPECIAL ORDER.

THAT "The Local Bodies' Loans Act, 1886," be adopted generally within the Woodville Road District.

I hereby certify that the above has been duly passed as a special order by the Woodville Road Board. Rowe FENNELL, Clerk, Woodville Road Board.

Woodville Road Board Office, Woodville, 2nd September, 1890.

Letters of Naturalisation issued.

Colonial Secretary's Office,

Wellington, 3rd September, 1890. IS Excellency the Governor has been pleased to issue Letters of Naturalisation, under "The Aliens Act, 1880," in favour of the under-mentioned persons:--

Name.	Occupati	on.	Residence.		
Ole Nielsen Ferdinand Georg War- lich	Tailor Gardener	•••	Wellington. Coromandel.		
Vincent Leo Kroupa Peter Thomsen	Printer Cooper	•••	Palmerston North. Waituna, Kiwitea.		
		W	V. R. RUSSELL.		

Notice to Mariners, No. 34 of 1890.

Marine Department, Wellington, 2nd September, 1890. THE following Notice to Mariners, received from the Portmaster, Brisbane, Queensland, is published for general information.

THOS. FERGUS, (For the Minister having charge of the Marine Department.)

MORETON BAY.—FLOATING BEACON AT ENTRANCE TO NORTH OR HOWE CHANNEL REPLACED.

THE floating beacon has now been placed in the position of The floating beacon has how been placed in the position of the fairway buoy which recently marked the entrance to the North or Howe Channel; and the fairway buoy, with staff and flag on it, has been moved to the position of the buoy which marked the western end of the East Bank; and the buoy which marked the latter has been taken away. The floating beacon is provided with a mast and black circular cage, the centre of the cage being about 22ft. above the wester

the water.

The beacon is also provided with a bell.

T. M. Almond,

Portmaster.

Department of Ports and Harbours, Brisbane, 9th August, 1890,

[No. 47

Commissioner's Decisions under Tariff Acts.

Department of Trade and Customs,

Wellington, 3rd September, 1890. T is hereby notified, for public information, that the Hon. the Commissioner of Trade and Customs has decided to interpret "The Customs and Excise Duties Act, 1898," in

Articles and how classed. Rate of Duty. French polish, as furniture-polish ... 15 per cent. Glass, ground, as glass, o.k., n.o.e. Gum, damar, as n.o.e. 15 per cent. . . Free. .. *Hickory rims, straight, as hickory felloes Free. • • *Hickory rims, bent, as bent wheel rims ... Iron-tapped nuts, separately imported, as 15 per cent. hardware 20 per cent. ۰. ... Kits, manilla, as baskets . 20 per cent. ۰. Keys, axle, as artificers' tools Labels, shirt, as a. & m.s... Free. • • ۰. Free. Machine, boring, woodworkers', as artificers' tools ... Paint, Tarr and Wonson's patent metallic or Free. copper (antifouling composition), as n.o.e. Pipes, bellows, as hardware Free. 20 per cent. Press and stamp, jewellers', as machinery 20 per cent. n.o.e. • • Ribbon of Bruges, as perfumery 25 per cent. . . • • Free 25 per cent. engines, as a. & m.s. ... Tree-wash (pest-exterminator), as n.o.e. *Twill, cotton, black-beetled, as a. & m.s. Free. ۰. Free. ۰. Free. • • Waterproof dressing, as n.o.e. Free. H. S. MCKELLAR, Secretary and Inspector.

Commissioner's Order No. 877.]

New Zealand Railways .- Public Notice.

TASMANIAN EXHIBITION.

Railway Department (Head Office), Wellington, 2nd September, 1890.

Wellington, 2nd September, 1890. G OODS consigned for exhibit at the Tasmanian Exhibition, to be opened in Launceston during November, 1890, will be carried free on the New Zealand Government railways, provided that they shall be so carried at the sole risk of the consignors, and that each package shall be consigned to the Official Agent for New Zealand, Exhibition, Launceston, and marked legibly—

" For exhibit at Tasmanian Exhibition,	T.E.
	1890.
" Launceston."	1030.

The loading and unloading must be done at the expense of the consignors. In the event of such exhibits being sold the full railway charges must be paid.

Exhibits returning may be conveyed free, provided no sale or exchange has been effected. A certificate to this effect must be produced, signed by the Secretary of the Exhibition, before the goods can be received for transit free of charge.

JAMES MCKERROW, J. P. MAXWELL W. M. HANNAY, Commissioners.

Te Makarini Scholarships, held at Te Aute College, Hawke's Bay.

THREE scholarships of the yearly value of £35, tenable for two years, are offered for competion. One of these scholarships is open to all Maoris that have regularly and continuously attended a Native school during the previous year, and are under sixteen years of age at the end of the month preceding the date of the examination; the other two scholarships are open to all Maoris that are under fifteen years of age at the end of the month preceding the date of the examination, and that have attended a Native village school regularly and continuously during the previous twelve months. These scholarships are offered for competition among Maori boys, on the conditions laid down in the regulations of the Trustees of the Te Makarini Scholarships Fund, as printed in the Native Schools Code, 1886, and in

the supplementary regulations that have been sent out to all teachers. The examination will be held at convenient centres on the 15th and 16th December, 1890.

Candidates must, either directly or through their teachers, send notice to the Inspector of Native Schools, Education Department, Wellington, of their intention to present themselves for examination. Such notice must be posted not later than the 31st October next.

Copies of the regulations and forms of notice may be obtained from teachers of Native schools and boarding institutions, the Secretaries to Education Boards, or the Secretary for Education.


JAMES H. POPE, Inspector of Native Schools. Wellington, 13th August, 1890.

Patent Office,

Application for Registration of a Trade-mark.

(No. 106.)

Wellington, 4th September, 1890. NOTICE is hereby given that ROBERTSON BROTHERS, of Horse-shoe Bay, Stewart Island, have applied to register, under "The Patents, Designs, and Trade-marks Act, 1889," the trade-mark of which the following is a representation :-



Nature of the Articles to which it is intended such Trademark shall apply.

Canned fish and oysters.

(No. 107.)

Class of Goods in connection with which the Applicants desire the Trade-Mark to be registered. Class No. 42.


Any person may, within two months of the date of this *Gazette*, give notice, in duplicate, at this office, of opposition to the registration of the trade-mark.

C. J. A. HASELDEN, Registrar of Patents, Designs, and Trade-marks.

Application for Registration of a Trade-mark.

Patent Office,

Wellington, 4th September, 1890. NOTICE is hereby given that LEASK AND CO., of Halfmoon Bay, Stewart Island, have applied to register, under "The Patents, Designs, and Trade-marks Act, 1889," the trade-mark of which the following is a representation :--



Nature of the Article to which it is intended such Trademark shall apply.

Preserved fish.

Class of Goods in connection with which the Applicants desire the Trade-mark to be registered. Class No. 42.

Any person may, within two months of the date of this *Gazette*, give notice, in duplicate, at this office of opposition to the registration of the trade-mark.

C. J. A. HASELDEN, Registrar of Patents, Designs, and Trade-marks.

Application for Registration of a Trade-mark.

(No. 108.)

Patent Office,

Wellington, 4th September, 1890. OTICE is hereby given that CHARLES BURNEY YOUNG and Edward BURNEY YOUNG, of Adelaide, South Australia, Vinegrowers, have applied to register, under "The Patents, Designs, and Trade-marks Act, 1889," the trade-mark of which the following is a representation :---



St. George,

Nature of the Articles to which it is intended such Trademark shall apply. Fermented liquors and spirits, such as beer, cider, wine,

whiskey, and liqueurs.

Class of Goods in connection with which the Applicants desire the Trade-mark to be registered. Class No. 43.

Any person may, within two months of the date of this *Gazette*, give notice, in duplicate, at this office of opposition to the registration of the trade-mark.

C. J. A. HASELDEN, Registrar of Patents, Designs, and Trade-marks.

Notice of Applications for Patents.

Patent Office, Wellington, 4th September, 1890. COMPLETE specifications relating to the under-men-tioned applications have been accepted, and are open to public inspection.

to public inspection. Any person may, at any time within two months from the date of this *Gazette*, give me notice in writing, in duplicate, of opposition to the grant of the patent, stating in such notice the particular grounds of his objection. No. 4561.—GEORGE JOHN HOSKINS and CHARLES HENRY HOSKINS, of Sydney, New South Wales, Engineers. An in-vention for an improved punching-machine, the same being more especially adapted for punching holes in cylindrical surfaces. surfaces.

-GEORGE JOHN HOSKINS and CHARLES HENRY No. 4562-HOSKINS, of Sydney, New South Wales, Engineers. An in-vention for an improved machine for caulking seams and joints in steam-boilers and other analogous constructions.

joints in steam-boilers and other analogous constructions. No. 4563.— MAXIMILIAN JOSEPH HARTUNG, of Botany, near Sydney, New South Wales, Analytical Chemist and Metallurgist. An invention for improvements in the treat-ment of metalliferous materials and ores for the production of plumbic salts and chlorine and the extraction of gold. No. 4565.—WILLIAM REID RUSSELL, of Adelaide, Engineer, WILLIAM HEITHERSAY, of Petersburg, Machinist, and ARTHUR LUCAS HARROLD, a member of the firm of Harrold Brothers, of Adelaide, Manufacturers and Machinery-merchants, all of South Australia. An invention for an improved ploughof South Australia. An invention for an improved plough-share, consisting of a reversible blade with a plug fitting into a corresponding recess in a socket-piece made and varied

No. 4566.—WILLIAM BOOTH, of "The Grip" Office, Rich-mond, Surrey, England, Merchant. An invention for a new

Monu, Surrey, England, Merchant. An invention for a new or improved tourniquet or screw-clamp. No. 4567.—WILLIAM BENJAMIN WALTERS, of Maryhill Terrace, Mornington, Dunedin, New Zealand, Engineer. An invention for improvements in the method of churning butter, to be known as "Walters's Patent Pneumatic Churn."

C. J. A. HASELDEN,

Registrar of Patents, Designs, and Trade-marks.

Notice of Applications for Patents.

Patent Office, Wellington, 4th September, 1890. OMPLETE specifications relating to the under-men-tioned applications have been accepted, and are open to public inspection.

to public inspection. Any person may, at any time within two months from the date of this Gazette, give me notice in writing, in duplicate, of opposition to the grant of the patent, stating in such notice the particular grounds of his objection. No. 4568.—ARTHUR COMETTI, of Reid Road, South Dun-edin, New Zealand, Carpenter. An invention for the pre-vention of rattling in every description of sliding window, door, or frame, and entitled "Cometti's Anti-window-rattler." No. 4569.—WILLIAN FAIRWEATHER of Blanheim New

rattler." No. 4569.—WILLIAM FAIRWEATHER, of Blenheim, New Zealand, Engineer, &c. An invention for the destruction of rabbits in burrows, to be called "Fairweather's Rabbits-in-burrows Suffocator." No. 4570.—PIERRE FINCH MARTINEAU BURROWS, of Auckland, New Zealand, Architect. An invention for im-provements in winders or reels for stretching fencing or other wire. other wire.

C. J. A. HASELDEN, Registrar of Patents, Designs, and Trade-marks.

Pative Land Court Potices.

Sitting of Court to hear and determine upon Applications for Rehearing

Native Land Court Office, Wellington, 29th August, 1890. NOTICE is hereby given that the Chief Judge, sitting with an Assessor, will, in open Court, at Otaki, on Friday, the 19th day of September, 1890, hear and determine upon the applications for rehearing upon the decisions of the Native Land Court mentioned in the Schedule hereto. All persons interested in the said applications are required to persons interested in the sum approach. attend at the time and place aforesaid. W. BRIDSON,

Registrar.

SCHEDULE.

Awaroa No. 12B (TOTARANUI). DECISION made the 6th day of August, 1889, on partition. MUAUPOKO.

Decision made the 1st day of August, 1889, declaring successors to Puarore Mukaka, deceased.

"The Native Lands Frauds Prevention Act, 1881," and the Native Lands Frauds Prevention Act 1881 Amendment Acts, 1888 and 1889.

Native Land Court Office, Wellington, 26th August, 1890. OTICE is hereby given that a Trust Commissioner will, under the authority and for the purposes of the said Acts, hold a Court at the Native Land Court Office, Grey-town, Wairarapa, on Saturday, the 13th day of September, 1890, at 10 o'clock in the forenoon, for investigating the cases montioned in the Schedule hereunder at which time and place all persons interested in the said cases, and having objections to any of the dealings, are hereby notified to attend.

Registrar.

SCHEDULE.

Potaka No. 3.

90-161. LEASE dated the 14th day of August, 1890, from Enoka Taitea and another to Alexander McKenzie,

PELORUS VALLEY, SECTION 3. 90-128. Transfer dated the 27th day of June, 1890, from Harota Hemi and others to David Dick and another.

The Native Lands Frauds Prevention Act, 1881," and the Native Lands Frauds Prevention Act 1881 Amendment Acts, 1888 and 1889.

Native Land Court Office,

Mative Land Court Office, Auckland, 27th August, 1890. NOTICE is hereby given that a Trust Commissioner will, under the authority and for the purposes of the said Acts, hold a Court at Shortland, on the 17th day of September, 1890, for investigating the case mentioned in the Schedule hereunder, at which time and place all persons interested in the said case, and having objections to the dealing, are hereby notified to attend. EDW. HAMMOND

Edw. HAMMOND,

Registrar.

SCHEDULE. WAIAU No. 1.

90-47. A CONVEYANCE dated the 4th day of June, 1890, made by Renata Winitana to Martha Jane Uncles,

974

THE NEW ZEALAND GAZETTE.

Sitting of the Native Land Court .- " The Native Land Court Act, 1886," and its Amendments.

Registrar's Office, Wellington, 18th August, 1890. Native Land Court sitting at Walkouaiti, Otago, on the 17th day of September, 1890, or as soon thereafter as the business of the Court will allow.

W. BRIDSON, Registrar.

SCHEDULE.

PARTITION.

						PARTITI	UN.		·
No.		N	ame of A ₁	plicant.				Name of Land,	Title, whether Crown Grant or otherwise, and Date of Issue.
1	Horomona Paatu		••		••	••		Kawapatu	Land has been parti- tioned. Partition orders not yet issued.
2	Horomona Paatu							Murakuku	• • •
3	Horomona Paatu							Putouhanu	••
4	Horomona Paatu	••	••		••			Muturoa Lake, Manawa- pouri, and 300 acres on the banks of the Waiau	Crown land.
5	Maika Nera, Hena	re Kin	gi Potiki	, and otl	iers	••	••	Tiniheti, Mutton Bird Island	
6	Maika Nera	••	••		••		••	Pohowaitai, Maitemoko, Mutton Bird Island.	Commissioner's award, 24th October, 1864.
7	Kaitai Pahi and o	thers	••	••	••	••		Poutaiinu (Poutama), Mutton Bird Island.	Commissioner's award, 24th October, 1864.
8	Reweti te Akau	••	••	••	••	••	••	Mutton Bird Island.	••
9	Tiopira Haimona :	and otl	hers		••	••	••	Te Irika Paraoa, in the district of Rakiura	1
10 11	Horomona Paatu Hoani Maaka Haj		••	••	•••	••	••	Centre Island Moeraki (No. ?)	Crown land. Partition order not is- sued.
12 13	Horomona Mauhe H. K. Karetai, T Pirihira, Weteri	imoti	Karetai,	 Riria I te Koaki	otiki, 1	 Ripeka Ka		Aropaki Koputai, Section No. 402	
14	Wiremu Tipene	••	••		••			Purakaunui (48 and 50)	Crown grant, 31st March, 1870.
15	Horomona Paatu	•••	•••	••••	••	•••	••	Oraka	Land has been parti- tioned. Partition orders not issued.
16	Henare Korako K	aretai,	Timoti ł	Karetai,	and Rir	ia Potiki		Maranuku (Molyneux)	Award of Native Land Court, May, 1868.
17	H. K. Karetai and	l Riria	Potiki	••		••	••	Te Ruatitiko, Lot 47, Block A2, Otago Heads	Crown grant, 31st March,

Sitting of the Native Land Court .--- "The Native Land Court Act, 1886," and its Amendments.

Registrar's Office, Wellington, 28th August, 1890. Native Land Court sitting at Greytown, Wairarapa, on the 13th day of September, 1890, or as soon thereafter as the business of the Court will allow.

W. BRIDSON, Registrar.

					Remov	L OF R	LESTRICI	TONS.	
No.		N	ame of A	pplicant.				Name of Land.	Title and Date of Issue.
1	Hoani Tawhiri		••	••	••		••	Ohau No. 3, Section 23	Partition order, 3rd July, 1889.
2	Erinora Tungia	•••		•••	••	••	••	Таиро No. 3	Certificate of title, 4th July, 1881.
3	Namana Tipuaki	••	••	••	••	••	••	Opuakiao, Section 2	Partition order, 9th November, 1889.
4	Marie Makirangi, for Hamuera te		te Retiu	ı, and Re	iniera Er	ihana, T	frustee	Polhill Gully, Section 8	Partition order, 21st March, 1888.
5	Heremaia Nikorin te Miha, Hemi Tahana, Pou Ta	na, Ra te Mił	na (as T	rustee f	or Taka	Hemi),	Kohea	Ramapuka (Makara)	Land Transfer certificate, 22nd July, 1887.
6	Turia Henare Roe Karaitiana te T	ra, Pare	anihia W	hawha E				Muhunoa No. 4, part o (100 acres)	Crown grant, 3rd July, 1881.

Application for the Appointment of a Trustee.

No.	Applicant.	Land.	Minor.	Title and Date of Issue.
1	Mohi Nopera	Pelorus No. 2	Henare te Mere	Crown grant, 14th October, 1857.

Alterations and Additions to the Scale of Fares, Rates, and Charges in force on the New Zealand Railways.

THE New Zealand Railway Commissioners, in exercise and pursuance of the powers conferred by "The Government Railways Act, 1887," do hereby make the following alterations in and additions to the scale of fares, rates, and charges on the New Zealand railways, to come into force on and after the first day of October, 1890:--

PART I.—PASSENGE	$\mathbf{RS}.$
------------------	----------------

Sectional Fares for Messrs. Cook and Son's Tours, in Lieu of those previously in force.

			Si	ngle Fare	s.	* Return	a Fares.
From	То	Route.	Days available for, including Day of Issue.	First.	Second.	First.	Second.
Auckland	Oxford	••	8	25/1	16/9	35/4	23/8
Oxford	Auckland	••	8	25/1	16/9	35/4	23/8
Auckland	Cambridge	••	8	18/11	12/8	26/8	17/9
Cambridge Auckland	Auckland Te Aroha	••	8	$rac{18/11}{21/7}$	$\frac{12/8}{14/4}$	26/8 30/4	17/9 20/3
Te Aroha	Auckland	••	8	$\frac{21}{21/7}$	14/4	30/4	20/3
Auckland	Lichfield	••	8	27/2	18/1	38/3	25/6
Lichfield	Auckland	••	8	27/2	18/1	38/3	25/6
Auckland	Te Kuiti Auckland	••	8	$\frac{23}{7}$ $\frac{23}{7}$	15/9 15/9	33/3 33/3	$\frac{22/2}{22/2}$
Te Kulti Te Aroha	Oxford	••	4	8/3	5/6	$\frac{35}{5}$	7/10
Oxford	Te Aroha		4	8/3	5/6	11/7	7/10
Te Aroha	Otorohanga	••	4	11/5	7/7	16/1	10/9
Otorohanga	Te Aroha	••	4	11/5	7/7	16/1	10/9
Te Aroha	Te Kuiti	••	4 4	13/6	9/0 9/0	19/0 19/0	12/8
Te Kuiti Otorohanga	Te Aroha Frankton Junction		4	$\frac{13/6}{5/7}$	9/0 3/9	7/11	12/8 5/3
Frankton Junction	Otorohanga	••	4	5/7	3/9	7/11	5/3
Auckland	Otorohanga		8	21/7	14/4	30/4	20/3
Otorohanga	Auckland	••	8	21/7	14/4	30/4	20/3
Oxford	Otorohanga	••	4	14/10	9/10	20/10	18/11
Otorohanga Oxford	Oxford Te Kuiti	••	4	$14/10 \\ 16/10$	9/10 11/3	$\frac{20}{10}$ $\frac{23}{9}$	$ \begin{array}{c c} 13/11 \\ 15/10 \end{array} $
Te Kuiti	Te Kuiti Oxford	· · ·	4	16/10	11/3 11/3	23/9 23/9	15/10 15/10
Te Awamutu	Frankton Junction		1	3/	2/	$\frac{1}{4/2}$	2/10
Frankton Junction	Te Awamutu	••	1	3/	2/	4/2	2/10
Auckland	Napier	Rail only, viâ Manukau, Taranaki,	8	49/4	33/0	69/7	46/7
Napier	Auckland	Palmerston, and Woodville Rail only, viâ Woodville, Palmer-	8	49/4	33/0	69/7	46/7
-		ston, Taranaki, and Manukau				•	
Auckland	Wellington	Rail only, viâ Manawatu, Tara- (8	48/0	32/1		
Wellington Auckland	Auckland Wellington) naki, and Onehunga Rail only, <i>viâ</i> Rimutaka, Tara- (8 8	$\frac{48/0}{48/11}$	$\frac{32/1}{32/8}$	69/1	46/2
Wellington	Auckland	i naki, and Onehunga	8	48/11	$\frac{32}{8}$	69/1	46/2
New Plymouth	Wellington		8	47/1	31/5	/-	,-
Wellington	New Plymouth	Viâ Taranaki and Manawatu	8	47/1	31/5		
Waitara	Wellington		8	46/4	30/10		4
Wellington	Waitara)	8	46/4 48/0	30/10 32/0	67/8	45/1
New Plymouth Wellington	Wellington New Plymouth	Rail only, viâ Taranaki and	8	48/0	32/0	67/8	$\frac{45}{1}$
Waitara	Wellington	Rimutaka	8	47/3	31/6	66/7	44/4
Wellington	Waitara	(). (8	47/3	81/6	66/7	44/4
Wanganui	Hawera	••	4	11/1	7/5	15/7	10/5
Hawera	Wanganui	Rail only vià Palmerston and (4 8	$\frac{11}{1}$ 29/5	7/5 19/7	$\frac{15}{7}$ $\frac{41}{5}$	10/5 27/7
Wanganui Napier	Napier Wanganui	Woodville	8	$\frac{23}{5}$	19/7	41/5	27/7
Wanganui	New Plymouth		8	$\frac{1}{20/1}$	13/5	28/3	18/11
New Plymouth	Wanganui	••	8	20/1	13/5	28/3	18/11
Eketahuna	Wellington	••	4	17/5	11/7	24/7	
Wellington	Eketahuna		4 8	$rac{17/5}{28/4}$	$\frac{11/7}{18/10}$	24/7	16/4
Wanganui Wellington	Wellington Wanganui	Viâ Manawatu	8	$\frac{26}{4}{28/4}$	18/10		
Masterton	Wellington		4	$\frac{10}{13}$	8/11	18/9	12/7
Wellington	Masterton	••	4	13'/4	8/11	18/9	12/7
Napier	Wellington	Rail only, viâ Rimutaka	8	85/8 95/0	23/6	49/7	33/2
Wellington	Napier		88	$\frac{35/3}{34/4}$	$23/6 \\ 22/10$	49/7	33/2
Napier Wellington	Wellington	Rail only, viâ Palmerston	8	$\frac{34}{4}$ 34/4	$\frac{22/10}{22/10}$		1
Napier	Hawera	Rail only viâ Palmerston and	8	39/4 39/4	26/3	55/5	86/11
Hawera	Napier) Woodville	8	39/4	26/3	55/5	36/11
Wellington	Wellington	Round trip, viâ Eketahuna,	8	33/11	22/7		
Wellington	Wellington	Woodville, Palmerston (Govern- ment Station, Wellington) Round trip, viâ Palmerston, Wood- ville, Eketahuna (Manawatu Company's Station, Wellington)		88/11	22/7		
Picton	Blenheim	Company's Station, Weinington)	1	5/0	4/0	7/6	5/0
Blenheim.	Picton	••	î	5/0	4/0	7/6	5/0
Nelson	Belgrove	••	1	4'/7	3/1	6/1	4/1
Belgrove	Nelson	••	1	4/7	3/1	6/1	4/1
Lyttelton	Springfield	••	4	9/7 0/7	6/4 6/4	13/6	8/11
Springfield	Lyttelton Springfield	••	4 4	9/7 8/3	6/4 5/6	13/6 11/7	8/11 7/10
Christchurch Springfield	Christchurch	••	4	8/3	5/6	11/7	7/10
Christehurch	Culverden		4	12/11	8/7	18/3	12/1
Culverden	Christchurch	••	4	12/11	8/7	18/3	12/1
Lyttelton	Culverden	••	4	$\frac{14}{3}$	9/6	20/	13/4
	Lyttelton	· · ·	4	14/3	9/6	20/	13/4
Culverden			i A '	1 / //7	1 0/0	on //7	
Christchurch	Mount Somers	••	4	$\frac{14}{7}$	9/9	20/7 20/7	13/8
AL 1 1 1		••	4 4 8	$rac{14}{7}\ 14/7\ 37/4$	9/9 9/9 24/10	20/7 20/ 7 52/6	13/8 13/8 35/

THE NEW ZEALAND GAZETTE.

SECTIONAL FARES FOR MESSRS. COOK AND SON'S TOURS-continued.

		· .		1				Si	ngle Fare	8.	* Returi	ı Fares.
From		То			Route.			Days available for, including Day of Issue.	First.	Second.	First.	Second
Ashburton	•••	Mount Somers						1	4/10	3/3	6/10	4/8
Mount Somers	•••	Ashburton	• •		••			1	4/10	3/3	6/10	4/8
Lyttelton	••	Fairlie Creek	••	Via Timaru			{	8	25/10		36/5	24/3
Fairlie Creek	••	Lyttelton	••)			(8	25/10	17/3	36/5	24/3
Lyttelton	••	Timaru	••		••			8	$\frac{19}{10}$ $\frac{19}{10}$	$13/3 \\ 13/3$	$27/11 \\ 27/11$	18/8 18/8
Timaru Christchurch	•• '	Lyttelton ' Fairlie Creek	••	b	••		(8	$\frac{19}{10}$ 24/9	16/6	$\frac{21}{10}$	23/2
Fairlie Creek		Christchurch	••	Viâ Timaru	••	••	1	8	$\frac{24}{9}$	16/6	34/10	23/2
Christehurch		Timaru	•••)'			,	8	18/9	12'/6	26/4	17/7
Timaru	••	Christehurch	••		••			8	18'/9	12/6	26/4	17/7
Lyttelton	••	Dunedin	• •		••			8	45/	30/	63/4	42/2
Dunedin	••	Lyttelton	۰.		••			8	45/	30/	63/4	42/2
Christehurch	••	Dunedin	••	i	••			8	43/1	28/9	60/8	40/6
Dunedin	••	Christehurch	••	ļ	••			8	$rac{43}{1}\ 23/1$	$28/9 \\ 15/4$	$\frac{60/8}{32/6}$	$ 40/6 \\ 21/7$
Port Chalmers	••	Timaru Port Chalmers	••		••			8	$\frac{23}{1}$	15/4 15/4	32/6	$\begin{bmatrix} 21/7 \\ 21/7 \end{bmatrix}$
Timaru Fairlie Creek	•••	Dunedin	••	{	••			8	$\frac{25}{1}$	$\frac{15/4}{21/1}$	$\frac{32}{0}$ 44/7	$\begin{array}{c c} 21/1 \\ 29/9 \end{array}$
Dunedin	•••	Fairlie Creek			••			8	31/8	$\frac{21}{21/1}$	44/7	29/9
Port Chalmers		Fairlie Creek						8	30/2	20/2	42/6	28/5
Fairlie Creek		Port Chalmers	•••					8	30'/2	20'/2	42'/6	28/5
Port Chalmers	••	Christchurch	• •		••			8	43/1	28/9	60/8	40/6
Christehurch	••	Port Chalmers			••			8	43/1	28/9	60/8	40/6
Dunedin	••	Palmerston	••		••			4	7/8	5/2	10/10	7/3
Palmerston	••	Dunedin	••		••			4	$\frac{7/8}{6/2}$	5/2	10/10	7/3
Port Chalmers Palmerston	••	Palmerston Port Chalmers	••		••			4	$\frac{6/2}{6/2}$	$4/1 \\ 4/1$	8/9 8/9	5/9 5/9
Palmerston	•••	Christchurch	•••		••			$\frac{\pi}{8}$	35/5	$\frac{4}{12}$	$\frac{3}{49/11}$	33/3
Christehurch		Palmerston	•••		••			8	35/5	$\frac{23}{7}$	$\frac{49}{11}$	33/3
Palmerston		Lyttelton						8	36/9	24/6	51/8	34/6
Lyttelton	••	Palmerston	••	1	••			8	36/9	24/6	51/8	34/6
Palmerston	••	Fairlie Creek	••		••			8	24/0	16/0	33/9	22/6
Fairlie Creek'	••	Palmerston	••		••			8	24/0	16/0	33/9	22/6
Dunedin	••	Invercargill	••		••			8	26/1	17/4	36/8	24/5
Invercargill	••	Dunedin	••		••			8	$\frac{26}{1}$	17/4	36/8	24/5
Bluff Dunedin	••	Dunedin Bluff	••		••			8	29/3 29/3	$19/6 \\ 19/6$	$\frac{41/2}{41/2}$	$\begin{array}{ c c c c c c c c c c c c c c c c c c c$
Dunedin	••	Timaru	••		••			8	$\frac{25}{3}$	16/5	$\frac{41/2}{34/7}$	$\frac{21/3}{23/1}$
Timaru	•••	Dunedin	•••					8	$\frac{24}{24}$	16/5	34/7	$\frac{23}{1}$
Port Chalmers		Invercargill)				8	$\frac{1}{27/9}$	18/6	39/0	26/0
Invercargill	••	Port Chalmers						8	27'/9	18/6	39/0	26/0
Dunedin	••	Lawrence	••		••			4	11/3	7/6	15/10	10/6
Lawrence	••	Dunedin	••		••			4	11/3	7/6	15/10	10/6
Port Chalmers	••	Lawrence	••		••			4	$\frac{12}{9}$	8/6 9/6	17/11	12/0
Lawrence Dunedin	٠٠	Port Chalmers	••	1	••		(4 8	$rac{12}{9}\ 32/10$	$\frac{8/6}{21/10}$	$\frac{17/11}{46/2}$	12/0 30/9
	••	Kingston Dunedin	••	Viâ Waimea		••	•••	8	$\frac{32}{10}$ $\frac{32}{10}$	$\frac{21}{10}$ $\frac{21}{10}$	$\frac{46/2}{46/2}$	30/9
Kingston Port Chalmers	•••	Kingston	•••	1			- 2	8	$\frac{32}{10}{34/4}$	$\frac{21}{10}$ 22/10	$\frac{40/2}{48/4}$	32/2
Kingston		Port Chalmers	•••	Via Waimea		••		8	$\frac{34}{4}$	$\frac{22}{10}$ 22/10	48/4	$\frac{32/2}{32/2}$
Bluff		Kingston		,			,	8	19/6	13/0	27/5	18/4
Kingston		Bluff			••			8	19/6	13/0	27/5	18/4
Bluff	••	Lumsden	••					8	12/4	8/3	17/5	11/7
Lumsden	••	Bluff	••		••			8	12/4	8/3	17/5	11/7
Invercargill	••	Kingston	••		••			4	$\frac{16}{4}$	10/10	23/0	
Kingston Invercargill	••	Invercargill Lumsden	••		••			$\begin{array}{c} 4\\ 4\end{array}$	$\frac{16/4}{9/4}$	$\frac{10/10}{6/3}$	$\frac{23}{0}$ 13/2	
Lumsden	••	Invercargill	••		••			4	9/4 9/4	6/3	$\frac{15/2}{13/2}$	8/1 8/1
Dunedin	•••	Lumsden	••)	••		1	8	25/8	17/2	$\frac{15}{2}$	24/1
Lumsden		Dunedin		- Viá Waimea		••	. 1	8	$\frac{10}{25/8}$	17/2	36/2	$\frac{24/1}{24/1}$
Port Chalmers		Lumsden		<i>Viâ</i> Waimea			Ì	8	27/2	18/1	38/3	25/6
Lumsden	••	Port Chalmers		J Fue Waimea		••	[]	8	27/2	18/1	38/3	25/6
Lumsden	••	Kingston	••		••		1	4	$\frac{7}{1}$	4/9	10/0	6/8
Kingston		Lumsden	••						7/1	4/9	10/0	6/8

* Tickets for return journeys are available for return for a calendar month from the date of issue.

Separate railway tickets for each journey indicated in the preceding Schedule will be issued upon presentation and in exchange only for Messrs. Cook and Son's coupon orders, in such manner and form as may be approved by the Commissioners, to tourists resident in other colonies or countries who are travelling in New Zealand.

Tickets from any starting-station will be issued only at that station. The coupon orders must be presented in the block; detached coupons will not be honoured. The coupon will be detached by the station clerk. Each coupon order must have the name and address of the person to whom issued. It must have the date-stamp and signature of the local agent, showing when issued to the holder. No tourist shall be entitled to draw more than one sectional ticket for the same journey during the same visit to the

colony. The tickets are not transferable.

Holders of sectional tickets may stop over at any intermediate station within the time for which the tickets are

The Commissioners do not guarantee the operation of the fares over the Wellington and Manawatu Company's line, except so far as may be agreed upon from time to time between the said Company and Messrs. Cook and Son's agent. Coupons issued under this agreement will not be available unless used within three months from date of issue.

The common seal of the New Zealand Railway Commissioners was hereunto affixed the twenty-first day of August, one thousand eight hundred and ninety, in the presence of

JAMES McKERROW, D MAXWELL,

(L.S.)

Railway Commissioners.

2 4

11

7

Crown Lands Notices.

Sale of Allotments, Town of Stratford, Taranaki Land District.

Crown Lands Office,

New Plymouth, 11th August, 1890. T is hereby notified that the under-mentioned allotments of Crown land in the Town of Stratford will be offered for sale at this office by public auction, for cash, at noon, on Saturday, the 13th September, 1890. Schedules and plans and all information may be obtained at this office

at this office. SIDNEY WEETMAN,

Commissioner of Crown Lands.

SCHEDULE.

·				
Section.	Area.	Upset Price		
.	A. R. P.	£ s. d.		
189	0 1 0	15 0 0		
202	010	10 0 0		
203	010	15 0 0		
229	010	15 0 0		
267	0 0 33	15 0 0		
356	0 1 0	10 0 0		
3	0 1 0	10 0 0		
359	0 1 0	10 0 0		
360	0 1 0	10 0 0		
747	0 0 36	15 0 0		
748	0 0 35	15 0 0		
862	0 1 0	10 0 0		

Sale of Second-class Land, Taranaki Land District.

Crown Lands Office,

Crown Lands Office, New Plymouth, 12th August, 1890. 7582 ACRES of second-class land, in 32 sections of from 160 to 521 acres each, in the Cape and Opunake Survey Districts, will be open for selection on the 10th September next, This block is situated about six miles eastward of the South Road, and is accessible by the Newell, Kahui, and Ngariki Roads. The nearest township is Rahotu, thirty miles south of New Plymouth, and ten miles north of Opunake. Plans, schedules of prices, forms of application, &c., may

Plans, schedules of prices, forms of application, &c., may be obtained at this office, and at the Land Office, Hawera.

SIDNEY WEETMAN,

Commissioner of Crown Lands.

Pastoral Lands, Westland, open for Sale on Application.

Crown Lands Office, Hokitika, 7th August, 1890. I hereby give notice that the under-mentioned runs have been submitted to auction and not sold, and will be open for sale on application, at the upset rental, after the

GERHARD MUELLER,

Commissioner of Crown Lands.

Rural Lands for Sale by Public Auction.

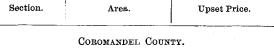
Crown Lands Office

Auckland, 26th July, 1890. Auckland, 26th July, 1890. T is hereby notified that the sections enumerated in the Schedule hereunder will be offered for sale by public uction, at this office, on Friday, the 12th September next, at 11 a.m.

THOS. HUMPHRIES.

Commissioner of Crown Lands.





Harataunaa Survey District

	II and any a sairey	200000				
	Block III.					
	A. R. P.		£	s.	d.	
	520 0 0	1	192	0	0	
	232 0 0		324	0	0	
tion	of Land · Section 2	broken	fores	at. 16	hur	00

Descript con-Description of Land: Section 2, broken forest land, con-taining a quantity of kauri; 4, broken forest land, contain-ing a quantity of kauri; situated at Cabbage Bay. MANUKAU COUNTY.

	Parish of T	uakau.		
104	80 2 0	1	50 6	6
105	68 3 0		$42 \ 19$	6
106	$197 \ 1 \ 0$	•	98 12	6
107	230 2 0		$115 \ 5$	0
108	302 3 0		$151 \ 7$	6
109	$274 \ 1 \ 0$		137 2	6
110	333 0 0	i	166 10	0

Description of Land: All the above are rich swamp sections, covered with flax, raupo, manuka, &c. Sections 109 and 110 have a few young kahikatea trees upon them. With the exception of Section 105, all the sections front the Waikato River, and are situated from two and a half to five miles from Tuakau Railway-station.

RODNEY COUNTY.						
	Pakiri Survey District.					
	Block IX.					
1	123 2 0	494	0	0		
2	104 0 0	520	0	0		
3	98 0 0	392	0	0		
5	242 2 0	212	4	0		
, and Sec. 5 of Block V.	236 0 0	118	0	0		

of Block V. [] Description of Land: Section 1, all heavy forest, contain-ing 1,250,000ft. of kauri; 2, heavy forest, containing about 2,000,000ft. of kauri; 3, all heavy forest, containing about 1,250,000ft. of kauri; 5, heavy forest, containing about 300,000ft. of kauri; 11, and Section 5 of Block V., nearly all burnt bush, containing about 250,000ft. of dead kauri.

]	Blo	ck V.			
L		203			1	$151 \ 10$	•
í ,•	1	295	0	0		147 10	0

Description of Land: Section 4, about half open fern and tea-tree land, remainder burnt bush, containing about 115,000ft. of dead kauri; 7, about two-thirds open fern and tea-tree, remainder burnt bush, containing about 250,000ft. of burnt kauri.

WAIPA COUNTY. Parish of Pukete.

26a 32	$\begin{array}{cccccccccccccccccccccccccccccccccccc$	$\begin{array}{cccccccccccccccccccccccccccccccccccc$
-	of Land, Section Of.	1

Description of Land: Section 26A is good soil and level, fronting the main road Hamilton to Ngaruawahia; 32 fronts Waikato River, it is poor, gravelly, flat, open land.

WAITEMATA COUNTY.

	Parish of	макатаи.	
180	208 3	0 208	15 0
181	$244 \ 2$	0 244	10 0
90	70 0	0 105	0 0
97	189 - 0	0 189	0 0

Description of Land: Nearly all heavy forest; Section 180 contains about 250,000ft. of kauri, 181 about 250,000ft. of kauri, 90 about 150,000ft. of kauri, 97 about 250,000ft. of The kauri is very scattered throughout the sections. kauri.

WHANGAREI COUNTY.						
	Parish of Otakairangi.					
.6	230 3 28	230 17	6			
7	241 1 25	$241 \ 7$	6			
	AT 3 00 11 10 10 1					

Description of Land: Section 16, all forest, containing 172 green and 6 dead kauri trees, about 350,000ft. of timber; 17, about 20 acres fern and scrub, remainder forest, contain-ing 98 green and 1 dead kauri trees, about 200,000ft. of timber.

Plans showing the positions of sections may be seen, and Lands office, Custom Street, Auckland. Terms of Sale: One-fifth to be deposited at close of sale; balance, together with Crown-grant fee (usually £1), within

thirty days.

[No. 47

SEPT. 4.]

Rural Lands for Sale by Public Auction.

Crown Lands Office,

Auckland, 22nd August, 1890. T is hereby notified that the sections enumerated in the Schedule hereunder will be offered for sale, by public auction, at this office, on Friday, the 3rd day of October next, at 11 a.m.

THOS. HUMPHRIES,

Commissio	mer or	Otown	$\Box v$

Section.	Section. Area.		
	HOKIANGA. COUNTY. Parish of Pupuke.		
E. pn. 86 87 N.W. pn. 105 N.W. pn. 112	A. R. P. 2 0 0 41 0 0 25 2 0 76 0 0	$\begin{array}{cccccccccccccccccccccccccccccccccccc$	

Description of Land: Broken forest land, containing more or less kauri, as follows: Section 87, about 150,000ft.; Sec-tion N.W. pn. 105, about 60,000ft.; Section N.W. pn. 112, about 1,280,000ft.

	WAITEMATA COUNTY.			
	Parish of Pukeatua.			
322	64 1 8	65	0	0
324	17 0 0	9	0	0

Description of Land: Section 322, partly forest, containing about 60,000ft. of kauri, soil medium; 324, mostly open, about 10 acres mixed bush, fair soil.

Parish of Paremoremo.

			- J					
	205	1	15	2^{4}	1	1 1	16 0	0
		i			_	1 7		
	Description	of Land :	Pool	c lau	nd.	covered	with	scrub.
					,			,
_ SI	tuated at Luc	cas oreek.						

Plans showing the positions of sections may be seen, and further information obtained, on application at the Crown Lands Office, Custom Street, Auckland.

Terms of Sale: One-fifth to be deposited at close of sale; balance, together with Crown-grant fee (usually £1), within thirty days.

Sale of Totara Timber on Crown Lands, Wellington District.

Crown Lands Office, Wellington, 4th August, 1890. N OTICE is hereby given, in terms of "The Land Act, 1885," and the regulations issued thereunder, that the trees on the under-mentioned sections will be put up for sale by public auction, at the upset price of 10s. per tree, at the Land Office, Wellington, on Tuesday, the 16th September, 1890, at noon. The purchaser shall pay 50 per centum of the purchase-money on the fall of the hammer, and the balance within thirty days from the date of the sale. He shall have the sole use of the land and the right to cut and remove all timber thereon during a period of five years from the same date :--date :-

MANGAHAO DISTRICT,

Section. Block.		No. of Totara Trees.	Estimated Superficial Feet.		
$\begin{array}{c} 129 \\ 133 \end{array}$	III. ″	$\substack{1,905\\500}$	4,685,000* 1,200,000†		

* On Section 129 there are, in addition, 66 kahikatea trees, esti-mated to contain 206,000 superficial feet, besides about 900 totara trees more or less unsound. + On Section 133 there are, in addition, about 1,500 totara trees more or less unsound. All the additional trees will be available to the purchaser, without extra payment, for the term of five years.

J. W. A. MARCHANT,

Commissioner of Crown Lands.

No.	Name of Deceased.	Colonial Residence.	Supposed British or Foreign Residence.	Date of Order.	Value or Estimated Value of Personal Estate.	Time of Deceased's Death.	Remarks.	
					17 7 01	T.1. 0 1000	D 1 (;)	
1	Alder, W. Clement	Auckland	••		Under £1	July 8, 1890	Relatives known.	
2	Apperly, Patience	Auckland	••	Aug. 2, 1890	Over £100	July 12, 1890	Relatives known.	
3	Baillie, Emilie M	Wellington	••	Aug. 8, 1890	Under £110	June 3, 1890	Relatives known.	
4	Baldwin, M. E.	Wellington	••	••	" £20	Aug. 17, 1890	Relatives known.	
5	Barker, John Charles	Palmerston N.	Shropshire		, £10	July 30, 1890	Relatives known.	
6	Brereton, William	Ngatimote	Queen's County,	Aug. 26, 1890	"£1100	April 2, 1890	Relatives known;	
		-	Ireland	-		-	will annexed.	
7	Churchyard, Thomas	Coldstream,	Woodbridge,	Aug. 2, 1890	"£150	July 1, 1890	Relatives known.	
	1	Hinds	Ipswich					
8	Cochrane, Robert	Naseby	·	Aug. 18, 1890	"£3000	July 10, 1890	Relatives known.	
9	Hay, George	Moonlight	Shetland		"£10	Aug. 6, 1890		
10	Holmes, Henry	Rangiora	••		" £20	July 26, 1890		
$\overline{11}$	Hudson, Thomas	Eglinton	••	Aug. 8, 1890	"£300	April 28, 1890	Relatives known:	
		0			,,	-T	will annexed.	
12	Irvine, Joseph	Greymouth	Shetland		"£20	July 29, 1890	Relatives known.	
$\tilde{13}$	James, Henry	Dunedin			"£1	July -, 1890		
14	Jeanne, Pierre	Masterton	Marseilles		″ £2	July 15, 1890		
15^{-11}	Lion, Charles P	Wellington	Paris		″ £21	July 27, 1890	Relatives known.	
$10 \\ 16$	McCarthy, John	Greymouth	Cork .		<i>" 60</i>	July 11, 1890	Termeryes whown.	
17	McKean, William.	Waipori			01	July 17, 1890		
18^{11}		Tauranga	Norwich	••	e100	July 24, 1890	Relatives known.	
$10 \\ 19$		Gimmerburn	Norwich Queen's County.	••	Ű (°10	Aug. 2, 1890	relatives known.	
19	Quinn, James	Gimmerburn	Ireland	••	" ±10	Aug. 2, 1090		
00	Garra Garrage	Dinia N Wainaa			"£10	Turna 20, 1900	Dolotino Incom	
20	Seys, George		••	••		June 30, 1890	Relatives known.	
21	Staley, Joseph	Auckland	••	••	" £55	June 30, 1890		
22	Symonds, Selina J.	Onehunga		••••••••	" £50	Aug. 20, 1890	Relatives known.	
23	Tofts, Helen Louisa	Wellington	••	Aug. 1, 1890	"£150	July 8, 1890	Relatives known.	
24	Wilson, Francis C.	Rangiora		Aug. 15, 1890	"£200	- 1869	Lost at sea.	
25	Wilson, James Dunn		••	••	"£10	July 28, 1890	Relatives known.	
26	Yarrall, Thomas W.	Nelson		Aug. 27, 1890	, <u>£</u> 200	May 12, 1890	Relatives known.	

PARTICULARS of the Estates of Deceased Persons which have been placed under the Charge of the PUBLIC TRUSTEE for Management during the Month of August, 1890.

Dated at Wellington, this 2nd day of September, 1890.

R. C. HAMERTON, Public Trustee,

482

Land Cransfer Act Notices.

NOTICE is hereby given that the several parcels of land hereinafter described will be brought under the pro-visions of "The Land Transfer Act, 1885," unless caveat be lodged forbidding the same in each case within one calendar month next after the date of publication hereof in the Gazette.

Gazette. Section 58, Block V., Town of Dunedin.—JANE MAC-DONALD, Applicant. Occupied by Miss Ross and — McElvoy. No. 3935. Sections 33, 34, 35, 36, 52, and part of 51, Block VII., Town of Dunedin.—JESSIE POMONA PROUDFOOT and GEORGE CHARLES PROUDFOOT, Applicants. Occu-pied by James Gibson, Samuel McMordie Strain, Mary Murley, James Whyte, and the Executors of John Mackay. No. 9336

Murley, James Whyte, and the Executive No. 3936. Part of Section 10, Block II., East Taieri District.— ARTHUR JOHN BURNS, Applicant. Occupied by John Renton. No. 3937. Part of Section 3, Block II., Anderson's Bay District.— ADAM BEGG, Applicant. Occupied by Sophia Harland. No. 3938. Part of Section 8, Block VI., Town District.—GEORGE CALDER, JOHN CALDER, and CLARA MARY URE FARNIE, Applicants. Occupied by Mrs. Smeltzch. No. 3939.

Diagrams may be inspected at this office. Dated this 30th day of August, 1890, at the Lands Registry Office, Dunedin.

G. G. BRIDGES,

479

Deputy District Land Registrar.

NOTICE is hereby given that GEORGE RAVEN, of Kurow, Saddler, claiming as next of kin of WILLIAM JOHN RAVEN, late of Waitaki, deceased, intestate, has applied to be registered as Proprietor of an estate in fee-simple in Section No. 7, Block III., Town of Naseby, Register-book, Vol. xi., folio 258: Applicant will be registered accordingly, unless caveat be lodged in this office forbidding the same within one calendar month from the date of publication hereof. publication hereof. Dated at the Lands Registry Office, Dunedin, this 29th day

of August, 1890. G G BRIDGES,

	G. G. BRIDGES,
478	Deputy District Land Registrar.

NOTICE is hereby given that the parcel of land herein-after described will be brought under the provisions of "The Land Transfer Act, 1885," unless caveat be lodged forbidding the same within one month from the date of the gazetting of this notice.

WILLIAM BLACKSTOCK.—106 acres 3 roods 33 perches, being Section 26, Block XII., Jacob's River Hundred. Occupied by one Neil McArthur. No. 2422. Diagrams may be inspected at this office.

Dated this 26th day of August, 1890, at the Lands Registry Office, Invercargill.

F. G. MORGAN, District Land Registrar. 477

NOTICE is hereby given that the parcel of land hereinafter described will be brought under the pro-visions of "The Land Transfer Act, 1885," unless caveat forbidding the same be lodged at this office within one calendar month after the date of the *Gazette* containing this notice.

notice.
Name of Applicant: JAMES CARTWRIGHT GEORGE, of New Plymouth, Dairy-factory Proprietor. Description of land: Allotments 289 and 315, New Plymouth. Area: 2 roods 3 perches. Occupied by Frederick Albert Ford. Diagrams may be inspected at this office. Dated this 27th day of August, 1890, at the Lands Registry Office. New Plymouth

Office, New Plymouth.

	W. STUART,
474	District Land Registrar.

NOTICE is hereby given that the several parcels of land hereinafter described will be brought under the pro-visions of "The Land Transfer Act, 1885," unless caveat be lodged forbidding the same on or before the 4th day of October, 1890.

October, 1890. 1961, 1962. ALEXANDER MONTGOMERIE.—1230 acres, Country Section 44N, also 120 acres, Country Section 279, Wanganui District. In occupation of Applicant. 2100. JAMES ALLAN.—51 acres, Rural Allotment 98, Okotuku District. In occupation of Applicant. 2104. PETER BELL.—6 acres 1 rood, part of Country Section 16, right bank Wanganui River. In occupation of A J Parsons

A. J. Parsons.

Diagrams may be inspected at this office. Dated this 3rd day of September, 1890, at the Lands Registry Office, Wellington.

GEO. B. DAVY, District Land Registrar.

Mining Notices.

STATEMENT OF THE AFFAIRS OF A COMPANY.

Name of company: The New Manukau Gold-mining Com-

Name of company: The New Manukau Gold-mining Com-pany (Limited). When formed, and date of registration: 10th February, 1883. Whether in active operation or not: In operation. Where business is conducted, and name of Legal Manager: 83, Queen Street, Auckland; Francis Angus White. Nominal capital: £30,000. Amount of capital subscribed: £1,500. Amount of capital actually paid up in cash : £1,500. Paid-up value of scrip given to shareholders, and amount of cash received for same: Nil.

Paid-up value of scrip given to shareholders, and amount of cash received for same: Nil.
Paid-up value of scrip given to shareholders on which no cash has been paid: Nil.
Number of shares into which capital is divided: 30,000.
Number of shares allotted: 30,000.
Amount paid up per share: 1s.
Amount called up per share: 1s.
Number and amount of calls in arrear: Nil.
Number of shares forfeited: Nil.

Number of shares forfeited : Nil. Number of forfeited shares sold, and money received for same: Nil.

Number of shareholders at time of registration of com-pany: 50.

Total amount of dividends declared : Nil. Total amount of dividends paid : Nil. Total amount of unclaimed dividends : Nil.

Amount of cash at bankers: £26 5s. 5d. Amount of cash in hand : Nil. Amount of debts directly due to the company: Nil.

Amount of debts considered good: Nil. Amount of contingent liabilities of the company: £145 1s. 1d.

I, Francis Angus White, the Manager of the New Manukau Gold-mining Company (Limited), do solemnly and sincerely declare that this is a true and complete statement of the affairs of the said company at the present date; and I make this solemn declaration conscientiously believing the same to be true, and by virtue of "The Justices of the Peace Act, 1882."

F. A. WHITE,

Manager. Declared at Auckland, this 7th day of August, 1890, before me—Frederick L. Prime, J.P. 483

SALT-WATER BEACH GOLD-DREDGING COMPANY (LIMITED).

NOTICE is hereby given that the following special reso-lution was passed upper incoming in the following special reso-N lution was passed unanimously at an extraordinary general meeting of shareholders in the Salt-water Beach Gold-dredging Company (Limited), held at the registered office of the company, 205, Hereford Street, Christchurch, on the 12th day of August, 1890, and that the same was confirmed at a subsequent general meeting held on the 27th August 1890 — August, 1890 :

"That the company be wound up voluntarily; and that Mr. E. S. Leversedge be appointed Liquidator of the com-pany; and that the remuneration of the Liquidator be £10."

E. S. LEVERSEDGE,

Liquidator, 205, Hereford Street, Christchurch.

Pribate Adbertisements.

484

NOTICE is hereby given that the Partnership hitherto existing between the undersigned, trading together in the City of Wellington as Auctioneers and Commission Agents, under the style of "NOBLE CAMPBELL AND CO.," was this day dissolved by mutual consent. All debts due by the late firm will be paid by Adolphus Henry Noble Campbell and Edward Frederick Noble Campbell (who will in future carry on the business under the said style of "Noble Camp-bell and Co."), and to whom all debts due to the late firm bell and Co."), and to whom all debts due to the late firm are to be paid. Dated at Wellington, this 27th day of August, 1890. F. NOBLE CAMPBELL. A. H. NOBLE CAMPBELL. E. F. NOBLE CAMPBELL. Witness J. A. N. Salmon Accountant to Messre Chan.

Witness-J. A. N. Salmon, Accountant to Messrs. Chap man, FitzGerald, and Tripp, Solicitors, Wellington. 474 475

980

ONEHUNGA PUBLIC HALL COMPANY (LIMITED), IN LIQUIDATION. A MEETING of the shareholders of the above company will be held in the Public Hall Lodge-room, Onehunga, on Tuesday, the 25th day of November, 1890. Business: To receive the report of the Liquidators. JAS. BEAVER, WM. BRIERLY, WM. BRIERLY, WM. STEVENSON,) Onehunga, 6th August, 1890. CANTON INSURANCE OFFICE (LIMITED). ESTABLISHED 1836. Subscribed capital £416,666 13s. 4d. Paid-up capital £83,333 6s. 8d.	the face of the advertisement. The New Zealand Gazette is published on Thursday even- ing in each week, and notices for insertion must be received
THE business of this old-established office for the	
Hawke's Bay District is carried on by the under-	CONTENTS.
signed, at his office, Tennyson Street, Napier. Wool insured from sheep's back to London against all	Appointments
risks on special terms.	CROWN LANDS NOTICES 978
H. A. BANNER,	LAND
480 Agent and Attorney for Hawke's Bay.	Exchange of Reserves
To the mottor of "The Companies Act 1982" and its	Possession resumed
In the matter of "The Companies Act, 1882," and its amendments, and in the matter of the Co-operative Con-	Proclamation revoked
fectionery Company (Limited).	Rural, open for Sale or Selection
NTOTICE is hereby given that at a general meeting of	LAND TRANSFER ACT NOTICES 980
shareholders of the Co-operative Confectionery Com-	MINING NOTICES
pany (Limited), held on the 1st day of August, 1890, a spe- cial resolution was duly passed that the said company be	
wound up voluntarily; and at a general meeting of share-	MISCELLANEOUS- Certain Sections of "The Resident Magistrates
holders of the said company, held on the 22nd day of	Act, 1867," in force
August, 1890, the said resolution was duly confirmed.	Commissioner's Decisions under Tariff Acts 973
Dated this 26th day of August, 1890.	Erratum
481 JOHN CLEGG, 481 Manse Street, Dunedin, Liquidator.	Letters of Naturalisation issued 972
in in solution, is and in the solution of the	Notice to Mariners
	Particulars of Estates of Deceased Persons 979 Patents 974
THE NEW ZEALAND GAZETTE.	Regulations under "The Mining Act, 1886 " 971
	Special Orders
C UBSCRIPTIONS.—The subscription is at the rate of 30s.	Te Makarini Scholarships 973
D per annum, PAYABLE IN ADVANCE. A less period than	Trade-marks 973
three months cannot be subscribed for. Single copies of the <i>Gazette</i> , 6d. each.	NATIVE LAND COURT NOTICES 974
Advertisements are charged at the uniform rate of 6d. per	PRIVATE ADVERTISEMENTS
line for each insertion.	
For half-yearly statements under the Mining Act the	RAILWAYS 973, 976
charge is 23s. All advertisements should be written on one side of the	VOLUNTEERS 972
paper, and signatures, &c., should be written in a legible	
hand.	By Anthority: GEORGE DIDSBURY, Govt. Printer, Wellington,

APPOINTMENTS	••	••	••		••	971
Crown Lands	Notices	••				978
LAND						
	of Reserve	es		• •		970
Possession				• •		970
Proclamat	ion revoke	d	••			969
Rural, ope	n for Sale	or Sele	ction	••		971
Set apart	for Grazing	g Runs	••	••	••	969
LAND TRANSFE	er Act No	TICES		••		980
MINING NOTIC	ES	••	••			980
MISCELLANEOU	[S					
Certain S	ections of	" The	Resider	nt Magist	trates	
Act, 186	7," in force	е	••	ँ	••	970
Commissic	oner's Deci	sions m	nde r Tar	iff Acts	• •	973
$\mathbf{Erratum}$	••	••		••		969
Letters of		ation is:	sued	••	••	972
Notice to I		••		••		972
Particular	s of Estate	s of De	ceased I	ersons	• •	979
			••	••	••	974
Regulation		The Mi	ning Act	, 1886 "	••	971
Special Or		.:•	••	••	••	972
Te Makari			••	••	••	973
Trade-mar	ks	••	••	• •	••	973
NATIVE LAND	Court No	TICES	••	•••		974
PRIVATE ADVE	RTISEMENT	's	••		••	980
RAILWAYS	••	••	••	••	973	, 976
VOLUNTEERS	••	••	••			972

